

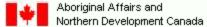
Reserve General Abstract Report

Selected Criteria:

Reserve: NICOLA MAMEET 1

Printed on: 2016/03/15 03:50 pm UNCLASSIFIED

Reserve: 07223 - NI	COLA MAMEET 1		
9 .	Columbia/BRITISH COLUMBIA		
Band: 695	- Lower Nicola		
MINUTES OF DECISIO	N		
Instrument Date:	1878/09/05	Term:	
Registration Number:	64656	Effective Date:	
Registration Date:	1979/08/29 12:00:00AM	Expiry Date:	
OCPC/MO Number:		Purpose:	
Land Affected:	RESERVE NEAR THE JUNCTIO	ON OF THE NICOLA AND MAN	MEET RIVERS
Grantor(s):	COMMISSIONER SPROAT		
Remarks:	VOL 3 PG 290-292 ALLOTS R	ESERVE	
ОСРС			
Instrument Date:	1906/03/08	Term:	
Registration Number:	X13784	Effective Date:	
Registration Date:	1972/12/05 12:00:00AM	Expiry Date:	
OCPC/MO Number:	PC #1906	Purpose:	RAILWAY
		Area:	16.550 Acres
Land Affected:	RIGHT -OF-WAY THROUGH R THE RAILWAY BELT	ESERVE PART OF THE SHAC	KAN RESERVE OUTSIDE OF
Grantor(s):	CROWN CANADA		
Grantee(s):	NICOLA KAMLOOPS AND SIM	ILKAMEEN COAL AND RAILV	VAY COMPANY
Remarks:	OCPC 1906 - PURSUANT TO SEC 35 OF THE INDIAN ACT THE SAID COMPANY IS ALLOWED TO ACQUIRE LAND FROM NICOLA MAMEET NOOAITCH SHACKAN RESERVE FOR RAILWAY PURPOSES		



Reserve General Abstract Report

Selected Criteria:

Reserve: NICOLA MAMEET 1

Printed on: 2016/03/15 03:50 pm UNCLASSIFIED

Reserve: 07223 - NI	COLA MAMEET 1			
_	Columbia/BRITISH COLUMBIA - Lower Nicola			
OCPC	- Lower Nicola			
Instrument Date:	1012/04/10	Term:		
Registration Number:	X13/85	Effective Date:		
Registration Date:	1972/12/05 12:00:00AM	Expiry Date:		
OCPC/MO Number:	PC #1912-952	Purpose:	RAILWAY	
		Area:	16.600 Acres	
Land Affected:	PARCEL OF LAND TO RIGHT (OF WAY TO WATER		
Grantor(s):	CROWN CANADA			
Grantee(s):	CANADIAN PACIFIC RAILWAY	COMPANY		
Remarks:	OCPC 1912-952 - AUTHORIZES ISSUANCE OF LETTERS PATENT TO COMPANY FOR SAID LAND SALES BOOK 1 FOLIO 42 SALE 1 SALE AND PLAN 831A STATE ACREAGE AS BEING 16.39			
MINUTES OF DECISIO	N			
Instrument Date:	1914/08/14	Term:		
Registration Number:	112954	Effective Date:		
Registration Date:	1987/07/20 12:00:00AM	Expiry Date:		
OCPC/MO Number:		Purpose:		
		Area:	11,356.000 Acres	
Land Affected:	KAMLOOPS DISTRICT, NEAR THE CONFLUENCE OF THE NICOLA RIVER AND GUICHON CREEK CLSR 215 AND 266			
Grantor(s):	ROYAL COMMISSION			
Grantee(s):	695 Lower Nicola			
Remarks:	VOL 1 PG 351 CONFIRMS RESERVE			

Affaires autochtones et

INDIAN LANDS REGISTRY SYSTEM

Reserve General Abstract Report

Selected Criteria:

Reserve: NICOLA MAMEET 1

Printed on: 2016/03/15 03:50 pm UNCLASSIFIED

Reserve: 07223 - NI	COLA MAMEET 1		
_	Columbia/BRITISH COLUMBIA		
Band: 695 PROV OC	- Lower Nicola		
	1022/07/26	T	
Instrument Date:		Term:	
Registration Number:	92925	Effective Date:	
Registration Date:	1984/02/20 12:00:00AM	Expiry Date:	
OCPC/MO Number:		Purpose:	
Land Affected:	KAMLOOPS DISTRICT, NEAR CREEK CLSR 215 AND 266	THE CONFLUENCE OF THE N	ICOLA RIVER AND GUICHON
Grantor(s):	CROWN BRITISH COLUMBIA		
Remarks:	OC #911 CONFIRMS RESERV	E AND ACCEPTS MIN OF DE	C REG #112954
ОСРС			
Instrument Date:	1924/07/19	Term:	
Registration Number:	12073	Effective Date:	
Registration Date:	1969/08/11 12:00:00AM	Expiry Date:	
OCPC/MO Number:	PC #1265	Purpose:	
Land Affected:	KAMLOOPS DISTRICT, NEAR CREEK CLSR 215 AND 266	THE CONFLUENCE OF THE N	ICOLA RIVER AND GUICHON
Grantor(s):	CROWN CANADA		
Remarks:	PC #1265 CONFIRMS RESERV	VE	

Printed on: 2016/03/15 03:50 pm Page 3 of 26

Reserve General Abstract Report

Selected Criteria:

Reserve: NICOLA MAMEET 1

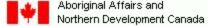
Printed on: 2016/03/15 03:50 pm UNCLASSIFIED

Reserve: 07223 - NICOLA MAMEET 1

Region/Province: British Columbia/BRITISH COLUMBIA

Band: 695 - Lower Nicola

Daliu. 093	- LOWEI MICOIA			
LEASE				
Instrument Date:	1948/07/03		Term:	1y 0m 0d
Registration Number:	121534		Effective Date:	1948/05/18
Registration Date:	1989/01/19 12:00:	00AM	Expiry Date:	1949/05/17
OCPC/MO Number:			Purpose:	AGRICULTURE
Land Affected:	PARCEL OF LAND AS	DESCRI	BED IN DOCUMENT	
Grantor(s):	CROWN CANADA			
Grantee(s):	ENG JIM			
Remarks:	FOR THE PURPOSE (OF GROW	ING POTATOES	
LEASE				
Instrument Date:	1948/07/03		Term:	1y 0m 0d
Registration Number:	121535		Effective Date:	1948/06/02
Registration Date:	1989/01/19 12:00:	00AM	Expiry Date:	1949/06/01
OCPC/MO Number:			Purpose:	AGRICULTURE
Land Affected:	PARCEL OF LAND AS	DESCRI	BED IN DOCUMEMT	
Grantor(s):	CROWN CANADA			
Grantee(s):	ENG JIM			
Remarks:	FOR THE PURPOSE (OF GROW	ING POTATOES	



Reserve General Abstract Report

Selected Criteria:

Reserve: NICOLA MAMEET 1

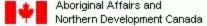
UNCLASSIFIED

Printed on: 2016/03/15 03:50 pm **Reserve: 07223 - NICOLA MAMEET 1** Region/Province: British Columbia/BRITISH COLUMBIA Band: 695 - Lower Nicola **PERMIT** Instrument Date: 1948/08/19 Term: 3y 0m 0d Registration Number: 120159 Effective Date: 1946/08/01 Registration Date: 1988/12/01 12:00:00AM Expiry Date: 1949/07/31 OCPC/MO Number: Purpose: Land Affected: AREA AS DESCRIBED IN DOCUMENT Grantor(s): CROWN CANADA Grantee(s): C W ALBRECHT Remarks: PERMISSION GRANTED TO RUN AND MAINTAIN A LINE FENCE ON PART OF THE **RESERVE**

OCPC Instrument Date: 1050/03/21

Instrument Date:	1950/03/21	Term:			
Registration Number:	X13786	Effective Date:			
Registration Date:	1972/12/05 12:00:00AM	Expiry Date:			
OCPC/MO Number:	PC #1950-1455	Purpose:	ROAD		
		Area:	.360 Acres		
Land Affected:	LANDS FOR ROAD RIGHT-OF-WAY AS SHOWN ON CLSR PLAN RD 3324				
Grantor(s):	CROWN CANADA				
Grantee(s):	PROVINCE OF BRITISH COLUMBIA				
Remarks:	OCPC 1950-1455 - AUTHORIZES TRANSFER OF LAND TO THE PROVINCE OF BRITISH COLUMBIA FOR ROAD PURPOSES PURSUANT TO PROVISIONS OF ORDER IN COUNCIL 1036 LOOSELEAF SALE 2 NO PATENT LOCATED				

Printed on: 2016/03/15 03:50 pm Page 5 of 26 **Reserve: 07223 - NICOLA MAMEET 1**



INDIAN LANDS REGISTRY SYSTEM

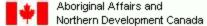
Reserve General Abstract Report

Selected Criteria:

Reserve: NICOLA MAMEET 1

Printed on: 2016/03/15 03:50 pm UNCLASSIFIED

_	Columbia/BRITISH COLUMBIA - Lower Nicola	1		
PROV OC	- Lower Nicola			
Instrument Date:	1951/01/30	Term:		
Registration Number:		Effective Date:		
	Aldods	Effective bate.		
Registration Date:	1973/06/11 12:00:00AM	Expiry Date:		
OCPC/MO Number:		Purpose:		
Land Affected:	CLOSED PORTIONS OF ROAD AS SHOWN IN GREEN ON PL		LA MAMEET INDIAN RESERVE	
Grantor(s):	PROVINCE OF BRITISH COLU			
	CROWN CANADA	,,,,,,,,,,,,,,,,,,,,,,,,,,,,,,,,,,,,,,,		
	OC#1951-207 - LAND TRANS	SFERRED TO CANADA		
ОСРС				
Instrument Date:	1955/02/25	Term:		
Registration Number:		Effective Date:		
Registration Date:	2000/05/18 11:35:30AM	Expiry Date:		
OCPC/MO Number:	PC #1955-12/284	Purpose:		
Land Affected:	WHOLE OF RESERVE			
Grantor(s):	CROWN CANADA			
Grantee(s):	695 Lower Nicola			
Remarks:	: PC #1955-12/284 - LOWER NICOLA TRIBE BE NOW KNOWN AS THE LOWER NICOLA, NOOAITCH AND SHACKAN BANDS AS SET OUT IN SCHEDULE ATTACHED - NICOLA MAMEET 1 UNDER LOWER NICOLA BAND			



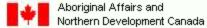
Reserve General Abstract Report

Selected Criteria:

Reserve: NICOLA MAMEET 1

Printed on: 2016/03/15 03:50 pm UNCLASSIFIED

Reserve: 07223 - NICOLA MAMEET 1 Region/Province: British Columbia/BRITISH COLUMBIA 695 - Lower Nicola **OCPC** Instrument Date: 1955/10/12 Term: Registration Number: 1263-10 Effective Date: Registration Date: 1970/05/04 12:00:00AM Expiry Date: OCPC/MO Number: PC #1955-1535 Purpose: GAS PIPELINE Area: 60.360 Acres Land Affected: RIGHT OF WAY IN RESERVE AS DESCRIBED IN DOCUMENT Grantor(s): CROWN CANADA Grantee(s): WESTCOAST TRAMSMISSION COMPANY LIMITED Remarks: PC #1955-1535 AUTHORIZES EASEMENT FOR RIGHT-OF-WAY FOR GAS PIPELINE -**BCR ATTACHED EASEMENT** Instrument Date: 1956/03/01 Term: Registration Number: 1263-10 Effective Date: 1956/03/01 Registration Date: 1970/05/04 12:00:00AM Expiry Date: OCPC/MO Number: Purpose: GAS PIPELINE Land Affected: RIGHT OF WAY IN RESERVE ACCORDING TO CLSR PLAN 4722 Grantor(s): CROWN CANADA Grantee(s): WESTCOAST TRANSMISSION COMPANY LIMITED Remarks: GAS PIPELINE RIGHT-OF-WAY AS PER CONDITIONS AS SET OUT IN AGREEMENT -SEE AUTHORIZING ORDER IN COUNCIL PC #1955-1535 ATTACHED



Reserve General Abstract Report

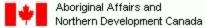
Selected Criteria:

Reserve: NICOLA MAMEET 1

Printed on: 2016/03/15 03:50 pm UNCLASSIFIED

Reserve: 07223 - NICOLA MAMEET 1 Region/Province: British Columbia/BRITISH COLUMBIA 695 - Lower Nicola **OCPC** Instrument Date: 1957/03/21 Term: Registration Number: X13787 Effective Date: Registration Date: 1972/12/05 12:00:00AM Expiry Date: OCPC/MO Number: PC #1957-363 Purpose: PIPELINE Area: .920 Acres Land Affected: WHOLE OF PARCEL A IN RESERVE CLSR PLAN 4421 Grantor(s): CROWN CANADA Grantee(s): WEST COAST TRANSMISSION COMPANY LTD Remarks: OCPC 1957-363 AUTHORIZES THE ISSUANCE OF LETTERS PATENT FOR PIPELINE PURPOSES PURSUANT TO SEC 35 OF THE INDIAN ACT RESERVING ALL MINES AND MINERALS LOOSELEAF SALE 4 PATENT REF# 152169 FILM 58 DOC 141 OCPC Instrument Date: 1957/07/04 Term: Registration Number: 2090-42 Effective Date: Registration Date: 1970/08/14 12:00:00AM Expiry Date: OCPC/MO Number: PC #1957-910 Purpose: GAS PIPELINE Land Affected: RIGHT OF WAY IN RESERVE Grantor(s): CROWN CANADA Grantee(s): INLAND NATURAL GAS CO LTD Remarks: PC #1957-910 - RIGHT OF WAY FOR CONSTRUCTING NATURAL GAS TRANSMISSION PIPELINE FOR AS LONG AS REQUIRED

Printed on: 2016/03/15 03:50 pm Page 8 of 26



Reserve General Abstract Report

Selected Criteria:

Reserve: NICOLA MAMEET 1

Printed on: 2016/03/15 03:50 pm UNCLASSIFIED


Reserve: 07223 - NICOLA MAMEET 1 Region/Province: British Columbia/BRITISH COLUMBIA Band: 695 - Lower Nicola **EASEMENT** Instrument Date: 1959/04/10 Term:

Registration Number: 10932 Effective Date: 1959/04/10 Registration Date: 1969/06/26 12:00:00AM Expiry Date: OCPC/MO Number: Purpose: GAS PIPELINE Area: 8.835 Acres Land Affected: RIGHT OF WAY AS PER SCHEDULE ENCLOSED CLSR PLAN 4574 Grantor(s): CROWN CANADA Grantee(s): INLAND NATURAL GAS CO LTD Remarks: FOR AS LONG AS REQUIRED FOR GAS PIPELINE THROUGH RESERVE AS PER CONDITIONS IN AGREEMENT

PERMIT

Instrument Date:	1959/06/08	Term:	1y 0m 0d		
Registration Number:	120158	Effective Date:	1959/06/01		
Danistustian Data	1005/10/04 10 00 0011	Francisco Datas	1000/05/04		
Registration Date:	1985/12/01 12:00:00AM	Expiry Date:	1960/05/31		
OCPC/MO Number:		Purpose:	SAND & GRAVEL		
Land Affected:	AREA AS SHOWN ON SKETCH ATT'D				
Grantor(s):	CROWN CANADA				
Grantee(s):	GEORGE F B CRESSY				
Remarks:	PERMISSION GRANTED FOR	PERMISSION GRANTED FOR THE REMOVAL OF SAND AND GRAVEL			

Printed on: 2016/03/15 03:50 pm Page 9 of 26 **Reserve: 07223 - NICOLA MAMEET 1**



INDIAN LANDS REGISTRY SYSTEM

Reserve General Abstract Report

Selected Criteria:

Reserve: NICOLA MAMEET 1

Printed on: 2016/03/15 03:50 pm UNCLASSIFIED

_	Columbia/BRITISH COLUMBIA			
Band: 695	- Lower Nicola			
BCR				
Instrument Date:	1960/09/15	Term:		
Registration Number:	13795	Effective Date:		
Registration Date:	1969/10/06 12:00:00AM	Expiry Date:		
OCPC/MO Number:		Purpose:	GAS PIPELINE	
Land Affected:	EASEMENT 40 FEET IN WIDTI	H THROUGH RESERVE		
Grantor(s):	695 - Lower Nicola			
Grantee(s):	INLAND NATURAL GAS CO LT	⁻ D		
Remarks:	GRANTS AN EASEMENT 40 FE	EET IN WIDTH THROUGH RE	SERVE LAND	
PERMIT				
Instrument Date:	1961/02/16	Term:	1y 0m 0d	
Registration Number:	120160	Effective Date:	1961/08/01	
Registration Date:	1988/12/01 12:00:00AM	Expiry Date:	1962/07/31	
OCPC/MO Number:		Purpose:		
Land Affected:	AREA AS DESCRIBED IN DOC	CUMENT		
Grantor(s):	CROWN CANADA			
Grantee(s):	MAURICE ROBERTS MINGAY			
Remarks:	PERMISSION GRANTED TO RUN AND MAINTAIN A LINE FENCE ON PART OF THE RESERVE			

Printed on: 2016/03/15 03:50 pm Page 10 of 26



Reserve General Abstract Report

Selected Criteria:

Reserve: NICOLA MAMEET 1


Printed on: 2016/03/15 03:50 pm UNCLASSIFIED

Reserve: 07223 - NICOLA MAMEET 1

Region/Province: British Columbia/BRITISH COLUMBIA

ballu: 695	- Lower Micola		
PERMIT			
Instrument Date:	1961/08/25	Term:	2y 0m 0d
Registration Number:	120161	Effective Date:	1961/09/01
Registration Date:	1988/12/01 12:00:00A	M Expiry Date:	1963/08/31
OCPC/MO Number:		Purpose:	GRAVEL PIT
Land Affected:	AS DESCRIBED IN DOCU	IMENT AND SHOWN ON SKETCH	ATT'D
Grantor(s):	CROWN CANADA		
Grantee(s):	NICILA VALLEY PAVING	GRAVEL AND BULLDOZING	
Remarks:	PERMISSION GRANTED	FOR THE REMOVAL OF GRAVEL F	ROM GRAVEL PIT
PERMIT			
Instrument Date:	1962/09/24	Term:	1y 0m 0d
Registration Number:	120162	Effective Date:	1962/05/15
Registration Date:	1988/12/01 12:00:00A	M Expiry Date:	1963/05/14
OCPC/MO Number:		Purpose:	SAND & GRAVEL
Land Affected:	PARCEL AS SHOWN ON	SKETCH ATT'D	
Grantor(s):	CROWN CANADA		
Grantee(s):	B & J SERVICE		
Remarks:	PERMISSION GRANTED	FOR THE REMOVAL OF SAND AN	D GRAVEL

Page 11 of 26 Printed on: 2016/03/15 03:50 pm



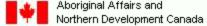
Reserve General Abstract Report

Selected Criteria:

Reserve: NICOLA MAMEET 1

UNCLASSIFIED Printed on: 2016/03/15 03:50 pm

Reserve: 07223 - NICOLA MAMEET 1 Region/Province: British Columbia/BRITISH COLUMBIA Band: 695 - Lower Nicola					
AGREEMENT					
Instrument Date:	1963/06/26	Term:			
Registration Number:	X13788	Effective Date:			
Registration Date:	1972/12/05 12:00:00AM	Expiry Date:			
OCPC/MO Number:		Purpose:	GAS PIPELINE		
		Area:	9.450 Acres		
Land Affected:	RIGHT-OF-WAY ACCORDING TO CLSR PLAN 51155				
Grantor(s):	CROWN CANADA				
Grantee(s):	ISLAND NATURAL GAS COMPANY LTD				
Remarks:	GRANTS RIGHT-OF-WAY FOR A GAS PIPELINE FOR AS LONG AS REQUIRED SEE APPROVING BCR ATT'D				
ОСРС					
Instrument Date:	1964/07/09	Term:			
Registration Number:	X13790	Effective Date:			
Registration Date:	1972/12/05 12:00:00AM	Expiry Date:			
OCPC/MO Number:	PC #1964-1004	Purpose:	ROAD		
		Area:	8.460 Acres		
Land Affected:	ALL THAT PART OF MERRITT-SAVONA ROAD SHOWN ON CLSR PLAN 51815 AND PLAN BC 215 ATT'D				
Grantor(s):	CROWN CANADA				
Grantee(s):	PROVINCE OF BRITISH COLU	MBIA			
Remarks:	OCPC 1964-1004 - AUTHORIZ AND TRANSFERS THE ADMIN BRITISH COLUMBIA PURSUAI AND MINERALS	ISTRATION AND CONTROL	TO THE PROVINCE OF		



Reserve General Abstract Report

Selected Criteria:

Reserve: NICOLA MAMEET 1

Printed on: 2016/03/15 03:50 pm UNCLASSIFIED

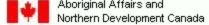
Reserve: 07223 - NICOLA MAMEET 1

Region/Province: British Columbia/BRITISH COLUMBIA

Band: 695	- Lower Nicola		
PERMIT			
Instrument Date:	1965/02/25	Term:	1y 0m 0d
Registration Number:	120163	Effective Date:	1965/01/01
Registration Date:	1988/12/01 12:00:00AM	Expiry Date:	1965/12/31
OCPC/MO Number:		Purpose:	SAND & GRAVEL
Land Affected:	PARCEL OF LAND AS DESCRI	BED IN DOCUMENT	
Grantor(s):	CROWN CANADA		
Grantee(s):	GEORGE CRESSY & SONS CO	NTRACTORS LTD	
Remarks:	PERMISSION GRANTED FOR	THE REMOVAL OF SAND ANI	D GRAVEL
PERMIT			
Instrument Date:	1965/03/29	Term:	1y 0m 0d
Registration Number:	120164	Effective Date:	1965/03/15
Registration Date:	1988/12/01 12:00:00AM	Expiry Date:	1966/03/14
OCPC/MO Number:		Purpose:	SAND & GRAVEL
Land Affected:	PARCEL OF LAND AS DESCRI	BED IN DOCUMENT	
Grantor(s):	CROWN CANADA		
Grantee(s):	NOEL BOULANGER		
Remarks:	PERMISSION GRANTED FOR	THE REMOVAL AND PROCES	SING OF SAND AND GRAVEL

Printed on: 2016/03/15 03:50 pm

Registration Date: 1972/02/17 12:00:00AM



INDIAN LANDS REGISTRY SYSTEM

Reserve General Abstract Report

Selected Criteria:

Reserve: NICOLA MAMEET 1

UNCLASSIFIED

Printed on: 2016/03/15 03:50 pm Reserve: 07223 - NICOLA MAMEET 1 Region/Province: British Columbia/BRITISH COLUMBIA Band: 695 - Lower Nicola **PERMIT** Instrument Date: 1966/11/15 Term: Registration Number: X10429 Effective Date: 1966/11/15

OCPC/MO Number: Purpose: HYDRO & COMMUNIC

Land Affected: RIGHT OF WAY OVER RESERVE AS SHOWN ON CLSR PLANS 50999 AND 52058 Grantor(s): CROWN CANADA

Grantee(s): BRITISH COLUMBIA HYDRO AND POWER AUTHORITY

Remarks: FOR AS LONG AS REQUIRED FOR THE PURPOSE OF DISTRIBUTION AND

TRANSMISSION OF ELECTRICAL ENERGY AND FOR COMMUNICATION PURPOSES -

Expiry Date:


APPROVING BCR ATTACHED

PERMIT

Term: 1y 0m 0d Instrument Date: 1967/01/12 Registration Number: 120165 Effective Date: 1966/03/01 Registration Date: | 1988/12/01 | 12:00:00AM Expiry Date: 1967/02/28 OCPC/MO Number: Purpose: SAND & GRAVEL Land Affected: PARCEL OF LAND AS DESCRIBED IN DOCUMENT Grantor(s): CROWN CANADA

Grantee(s): NOEL BOULANGER

Remarks: PERMISSION GRANTED TO REMOVE AND PROCESS SAND AND GRAVEL



Reserve General Abstract Report

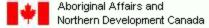
Selected Criteria:

Reserve: NICOLA MAMEET 1

Printed on: 2016/03/15 03:50 pm UNCLASSIFIED

Reserve: 07223 - NI	COLA MAMEET 1			
_	Columbia/BRITISH COLUMBIA			
	- Lower Nicola			
PROV OC		1		
Instrument Date:		Term:		
Registration Number:	43592	Effective Date:		
Registration Date:	1975/10/28 12:00:00AM	Expiry Date:		
OCPC/MO Number:		Purpose:		
Land Affected:	ALL THAT CLOSED PORTION SHOWN OUTLINED IN GREEN			
Grantor(s):	CROWN BRITISH COLUMBIA			
Grantee(s):	CROWN CANADA			
Remarks:	: OC# 143 - LAND TRANSFERRED TO CROWN CANADA SEE ORDER IN COUNCIL PC 1967-1251 REG# X13791			
PERMIT				
Instrument Date:	1967/06/12	Term:	1y 0m 0d	
Registration Number:	120166	Effective Date:	1967/03/15	
Registration Date:	1988/12/01 12:00:00AM	Expiry Date:	1968/03/14	
OCPC/MO Number:		Purpose:	SAND & GRAVEL	
Land Affected:	PARCEL OF LAND AS DESCRI	BED IN DOCUMENT		
Grantor(s):	CROWN CANADA			
Grantee(s):	NOEL BOULANGER			
Remarks:	PERMISSION GRANTED TO R	EMOVE AND PROCESS SAND	AND GRAVEL	

Printed on: 2016/03/15 03:50 pm Page 15 of 26



Reserve General Abstract Report

Selected Criteria:

Reserve: NICOLA MAMEET 1

Printed on: 2016/03/15 03:50 pm UNCLASSIFIED

Reserve: 07223 - NICOLA MAMEET 1 Region/Province: British Columbia/BRITISH COLUMBIA 695 - Lower Nicola **OCPC** Instrument Date: 1967/06/22 Term: Registration Number: X13791 Effective Date: Registration Date: | 1972/12/05 | 12:00:00AM Expiry Date: OCPC/MO Number: PC #1967-1251 Purpose: Land Affected: (A) THE WHOLE OF THE OLD ROAD CLSR 52806 - 4.2 ACRES (B) ALL THAT PART OF THE MERRITT-SAVONA ROAD CLSR 52806 EXCEPT THOSE PARTS LYING WITHIN THE ROAD CLSR 4896 - 7.04 ACRES Grantor(s): CROWN CANADA Grantee(s): 695 Lower Nicola CROWN BRITISH COLUMBIA Remarks: OCPC 1967-1251 - THE LANDS IN SCHEDULE A BE SET ASIDE FOR THE USE AND BENEFIT OF THE LOWER NICOLA BAND AS AN ADDITION TO NICOLA MAMEET INDIAN RESERVE NO 1 THE CONTROL MANAGEMENT AND ADMINISTRATION OF THE SAID LANDS IN SCHEDULE B ARE HEREBY TRANSFERRED TO THE PROVINCE OF BRITISH COLUMBIA PURSUANT TO SEC 35 OF THE INDIAN ACT WHEN NO LONGER REQUIRED FOR SUCH PURPOSES REVERTS BACK TO THE CROWN **PERMIT** Term: 3y 0m 0d Instrument Date: 1972/06/30 Registration Number: X13599 Effective Date: 1970/06/01 Registration Date: 1972/11/15 12:00:00AM Expiry Date: 1973/05/31 OCPC/MO Number: Purpose: GRAZING Land Affected: ALL THAT PORTION LYING BETEEN THE WESTERN BOUNDARY OF RESERVE AND THE DOUGLAS LAKE ROAD AS SHOWN OUTLINED IN RED ON SKETCH ATT'D Grantor(s): CROWN CANADA Grantee(s): JEAN RUBY GAVELIN KARL GAVELIN Remarks: FOR THE PURPOSE OF KEEPING AND GRAZING LIVESTOCK

Reserve General Abstract Report

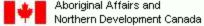
Selected Criteria:

Reserve: NICOLA MAMEET 1

Printed on: 2016/03/15 03:50 pm UNCLASSIFIED

Reserve: 07223 - NICOLA MAMEET 1 Region/Province: British Columbia/BRITISH COLUMBIA 695 - Lower Nicola **PERMIT** Instrument Date: 1974/03/01 Term: Registration Number: 51310 Effective Date: 1974/03/01 Registration Date: 1977/03/09 12:00:00AM Expiry Date: OCPC/MO Number: Purpose: POWERLINE Land Affected: PORTION OF RESERVE AS SHOWN OUTLINED IN RED ON SCHEDULE A ATTACHED Grantor(s): CROWN CANADA Grantee(s): BRITISH COLUMBIA HYDRO AND POWER AUTHORITY Remarks: FOR AS LONG AS REQUIRED FOR THE DISTRIBUTION AND TRANSMISSION OF ELECTRICAL ENERGY DIRECTLY TO CUSTOMERS ON RESERVE **PERMIT** Instrument Date: 1975/12/29 Term: Registration Number: 48083 Effective Date: 1975/12/29 Registration Date: 1976/07/20 12:00:00AM Expiry Date: OCPC/MO Number: Purpose: POWERLINE Land Affected: PORTION OF RESERVE AS SHOWN IN RED ON SCHEDULE A ATTACHED Grantor(s): CROWN CANADA Grantee(s): BRITISH COLUMBIA HYDRO AND POWER AUTHORITY Remarks: FOR AS LONG AS REQUIRED FOR THE TRANSMISSION AND DISTRIBUTION OF ELECTRICAL ENERGY DIRECTLY TO CUSTOMERS

Page 17 of 26



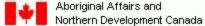
Reserve General Abstract Report

Selected Criteria:

Reserve: NICOLA MAMEET 1

Printed on: 2016/03/15 03:50 pm UNCLASSIFIED

Reserve: 07223 - NICOLA MAMEET 1					
Region/Province: British Columbia/BRITISH COLUMBIA					
Band: 695 - Lower Nicola					
PERMIT					
Instrument Date:	1976/09/20	Term:			
Registration Number:	52576	Effective Date:	1976/09/20		
Registration Date:	1977/05/09 12:00:00AM	Expiry Date:			
OCPC/MO Number:		Purpose:	POWERLINE		
Land Affected:	PORTION OF RESERVE AS SHOWN OUTLINED IN RED ON SCHEDULE A ATTACHED				
Grantor(s):	CROWN CANADA				
Grantee(s):	BRITISH COLUMBIA HYDRO AND POWER AUTHORITY				
Remarks:	GRANTS THE RIGHT TO CONSTRUCT OPERATE AND MAINTAIN ONE OR MORE LINES FOR THE TRANSMISSION AND DISTRIBUTION OF ELECTRICAL ENERGY ALSO TO CONSTRUCT EXTENSIONS OF ORIGINAL LINES SUBJECT TO SKETCHES TO BE PROVIDED AND CONSENT OF BAND AND CROWN TO BE OBTAINED				
PERMIT					
Instrument Date:	1976/11/29	Term:			
Registration Number:	54437	Effective Date:	1976/11/29		
Registration Date:	1977/08/29 12:00:00AM	Expiry Date:			
OCPC/MO Number:		Purpose:	HYDRO & COMMUNIC		
Land Affected:	PORTION OF RESERVE AS SHOWN OUTLINED IN RED ON SCHEDULE A ATTACHED				
Grantor(s):	CROWN CANADA				
Grantee(s):	BRITISH COLUMBIA TELEPHONE COMPANY BRITISH COLUMBIA HYDRO AND POWER AUTHORITY				
Remarks:	FOR AS LONG AS REQUIRED FOR THE DISTRIBUTION AND TRANSMISSION OF ELECTRICAL ENERGY AND TELECOMMUNICATIONS DIRECTLY TO CUSTOMERS				



Reserve General Abstract Report

Selected Criteria:

Reserve: NICOLA MAMEET 1

Printed on: 2016/03/15 03:50 pm UNCLASSIFIED

Reserve: 07223 - NICOLA MAMEET 1 Region/Province: British Columbia/BRITISH COLUMBIA 695 - Lower Nicola **PERMIT** Instrument Date: 1978/08/02 Term: Registration Number: 61036 Effective Date: 1978/08/02 Registration Date: | 1978/12/05 | 12:00:00AM Expiry Date: OCPC/MO Number: Purpose: HYDRO & COMMUNIC Land Affected: PORTION OF RESERVE AS SHOWN OUTLINED IN RED ON SCHEDULE A ATTACHED Grantor(s): CROWN CANADA Grantee(s): BRITISH COLUMBIA TELEPHONE COMPANY BRITISH COLUMBIA HYDRO AND POWER AUTHORITY Remarks: FOR AS LONG AS REQUIRED FOR THE DISTRIBUTION AND TRANSMISSION OF ELECTRICAL ENERGY AND FOR COMMUNICATION PURPOSES **PERMIT** Term: 1y 0m 0d Instrument Date: 1979/12/17 Registration Number: 80637 Effective Date: 1979/08/20 Registration Date: 1982/03/11 12:00:00AM Expiry Date: 1980/08/19 OCPC/MO Number: Purpose: Area: 3.041 Acres Land Affected: PORTION OF LOT 118 AS SHOWN OUTLINED IN GREEN ON ATTACHED DISTRICT PLAN 68-12 Grantor(s): DEPARTMENT OF INDIAN AND NORTHERN AFFAIRS Grantee(s): BRITISH COLUMBIA DEPARTMENT OF HIGHWAYS Remarks: FOR THE PURPOSE OF STORAGE OF GRAVEL

Page 19 of 26

Reserve General Abstract Report

Selected Criteria:

Reserve: NICOLA MAMEET 1

Printed on: 2016/03/15 03:50 pm UNCLASSIFIED

Reserve: 07223 - NICOLA MAMEET 1 Region/Province: British Columbia/BRITISH COLUMBIA 695 - Lower Nicola **PERMIT** Instrument Date: 1980/01/22 Term: Registration Number: 70321 Effective Date: 1980/01/22 Registration Date: | 1980/08/13 | 12:00:00AM Expiry Date: OCPC/MO Number: Purpose: HYDRO & COMMUNIC Land Affected: PORTION OF RESERVE AS SHOWN OUTLINED IN RED ON SCHEDULE A ATTACHED Grantor(s): CROWN CANADA Grantee(s): BRITISH COLUMBIA TELEPHONE COMPANY BRITISH COLUMBIA HYDRO AND POWER AUTHORITY Remarks: FOR AS LONG AS REQUIRED FOR THE DISTRIBUTION AND TRANSMISSION OF ELECTRICAL ENERGY AND FOR COMMUNICATION PURPOSES **BCR** Instrument Date: 1982/10/01 Term: Registration Number: 85551 Effective Date: Registration Date: 1983/01/10 12:00:00AM Expiry Date: OCPC/MO Number: Purpose: Land Affected: PORTION OF RESERVE AS SHOWN OUTLINED IN RED ON DRAWING QP3-058-139 ATT'D Grantor(s): CROWN CANADA Grantee(s): BRITISH COLUMBIA TELEPHONE COMPANY Remarks: EXTENSION OF PERMIT REG# 70321

Reserve: 07223 - NICOLA MAMEET 1

INDIAN LANDS REGISTRY SYSTEM

Reserve General Abstract Report

Selected Criteria:

Reserve: NICOLA MAMEET 1

Printed on: 2016/03/15 03:50 pm UNCLASSIFIED

Region/Province: British Columbia/BRITISH COLUMBIA Band: 695 - Lower Nicola					
BCR					
Instrument Date:	1983/01/13	Term:			
Registration Number:	88785	Effective Date:			
Registration Date:	1983/07/29 12:00:00AM	Expiry Date:			
OCPC/MO Number:		Purpose:			
Land Affected:	PORTION OF RESERVE AS SHOWN ON B.C. HYDRO DRAWING NO E605-6-82 ATT'D				
Grantor(s):	CROWN CANADA				
Grantee(s):	BRITISH COLUMBIA TELEPHONE COMPANY BRITISH COLUMBIA HYDRO AND POWER AUTHORITY				
Remarks:	EXTENSION OF PERMIT REG# 70321				
BCR					
Instrument Date:	1986/06/04	Term:			
Registration Number:	110232	Effective Date:			
Registration Date:	1987/01/19 12:00:00AM	Expiry Date:			
OCPC/MO Number:		Purpose:			
Land Affected:	LANDS AS SHOWN OUTLINED IN DRAWING NO E605-03-86 ATT'D				
Grantor(s):	CROWN CANADA				
Grantee(s):	BRITISH COLUMBIA TELEPHONE COMPANY BRITISH COLUMBIA HYDRO AND POWER AUTHORITY				
Remarks:	EXTENSION OF PERMIT REG# 54437				

Reserve General Abstract Report

Selected Criteria:

Reserve: NICOLA MAMEET 1

Printed on: 2016/03/15 03:50 pm UNCLASSIFIED

Reserve: 07223 - NICOLA MAMEET 1 Region/Province: British Columbia/BRITISH COLUMBIA 695 - Lower Nicola **OCPC** Instrument Date: 1995/08/16 Term: Registration Number: 235597 Effective Date: Registration Date: | 1995/09/18 | 9:19:50AM Expiry Date: OCPC/MO Number: PC #1995-1375 Purpose: Land Affected: STATUTORY RIGHT OF WAY SHOWN ON CLSR 70177 EXCEPT PART SHOWN AS OLD ROAD ON PLAN Grantor(s): CROWN CANADA Grantee(s): CROWN BRITISH COLUMBIA Remarks: CONSENTS TO EXERCISE OF AUTHORITY PURSUANT TO SEC 53(1) OF THE INDIAN ACT MINES AND MINERALS EXCLUDED **OCPC** Instrument Date: 1995/08/16 Term: Registration Number: 235599 Effective Date: Registration Date: 1995/09/18 9:29:05AM Expiry Date: OCPC/MO Number: PC #1995-1376 Purpose: Land Affected: STATUTORY RIGHT OF WAY SHOWN ON CLSR 70177 EXCEPT THAT PART SHOWN AS OLD ROAD ON PLAN Grantor(s): CROWN CANADA Grantee(s): CROWN BRITISH COLUMBIA Remarks: PC #1995-1376 AUTHORIZES TRANSFER OF ADMINISTRATION AND CONTROL PURSUANT TO SEC 35(3) OF THE INDIAN ACT MINES AND MINERALS EXCLUDED

Reserve General Abstract Report

Selected Criteria:

Reserve: NICOLA MAMEET 1

Printed on: 2016/03/15 03:50 pm UNCLASSIFIED

Reserve: 07223 - NICOLA MAMEET 1 Region/Province: British Columbia/BRITISH COLUMBIA 695 - Lower Nicola **PERMIT** Term: 3y 0m 0d Instrument Date: 1995/08/31 Registration Number: 235350 Effective Date: 1995/03/01 Registration Date: 1995/09/06 10:13:28AM Expiry Date: 1998/02/28 OCPC/MO Number: Purpose: OFFICES Land Affected: PORTION OF RESERVE AS DESCRIBED IN DOCUMENT PLAN BC 215 Grantor(s): CROWN CANADA Grantee(s): THE SALVATION ARMY Remarks: FOR A PORTABLE MOBILE OFFICE TRAILER FOR RESIDENTIAL YOUTH TREATMENT CENTRE **TRANSFER** Instrument Date: 1995/09/11 Term: Registration Number: 235602 Effective Date: Registration Date: 1995/09/18 9:38:14AM Expiry Date: OCPC/MO Number: Purpose: Land Affected: STATUTORY RIGHT OF WAY SHOWN ON CLSR 70177 EXCEPT PART SHOWN AS OLD ROAD ON PLAN. Grantor(s): CROWN CANADA Grantee(s): CROWN BRITISH COLUMBIA CROWN CANADA Remarks: TRANSFERS ADMINISTRATION AND CONTROL PURSUANT TO SEC 5(1) OF THE FEDERAL REAL PROPERTY REGULATIONS MINES AND MINERALS EXCLUDED

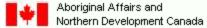
Reserve General Abstract Report

Selected Criteria:

Reserve: NICOLA MAMEET 1

Printed on: 2016/03/15 03:50 pm UNCLASSIFIED Reserve: 07223 - NICOLA MAMEET 1 Region/Province: British Columbia/BRITISH COLUMBIA Band: 695 - Lower Nicola **DESIGNATION** Term: 64y 0m 0d Instrument Date: 1997/10/30 Registration Number: 261078 Effective Date: 1998/04/23 Registration Date: 1998/05/12 9:28:17AM Expiry Date: 2062/04/22 OCPC/MO Number: Purpose: FOR LEASE Area: 1.210 Hectares Land Affected: LOT 302 CLSR 80274 Grantor(s): 695 - Lower Nicola Remarks: ACCEPTING OCPC #1998-670 ATT'D **AGREEMENT** Instrument Date: 1998/02/18 Term: Registration Number: 259778 Effective Date: Registration Date: 1998/03/12 8:06:24AM Expiry Date: OCPC/MO Number: Purpose: Land Affected: PTN SHOWN AS CROSS-HATCHED ON CLSR 77358 IDENTIFIED AS "R/W TO BE CANCELLED" Grantor(s): BC GAS UTILITY LTD. Grantee(s): CROWN CANADA Remarks: PERMIT REG #10932 - PTN OF R/W NO LONGER REQUIRED

Printed on: 2016/03/15 03:50 pm Page 24 of 26



Reserve General Abstract Report

Selected Criteria:

Reserve: NICOLA MAMEET 1

Printed on: 2016/03/15 03:50 pm UNCLASSIFIED Reserve: 07223 - NICOLA MAMEET 1 Region/Province: British Columbia/BRITISH COLUMBIA 695 - Lower Nicola **OCPC** Instrument Date: 1998/04/23 Term: Registration Number: 261078 Effective Date: Registration Date: | 1998/05/12 9:28:17AM Expiry Date: OCPC/MO Number: PC #1998-670 Purpose: Land Affected: LOT 302 CLSR 80274 Grantor(s): CROWN CANADA Remarks: PC #1998-670 - ACCEPTS DESIGNATION ATT'D **BCR** Instrument Date: 2006/04/06 Term: Registration Number: 342665 Effective Date: Registration Date: 2006/10/23 1:49:08PM Expiry Date: OCPC/MO Number: Purpose: Land Affected: PTN OF RESERVE AS SHOWN ON PLAN ATTACHED Grantor(s): 695 - Lower Nicola Grantee(s): TELUS COMMUNICATIONS INC Remarks: EXTENTION OF PERMIT #70321 **BCR** Instrument Date: 2006/04/06 Term: Registration Number: 342666 Effective Date:

Registration Date: 2006/10/23 1:52:09PM Expiry Date: OCPC/MO Number: Purpose: Land Affected: PTN OF RESERVE AS SHOWN ON PLAN ATTACHED Grantor(s): 695 - Lower Nicola Grantee(s): TELUS COMMUNICATIONS INC Remarks: EXTENSION OF PERMIT REG #70321

Reserve General Abstract Report

Selected Criteria:

Reserve: NICOLA MAMEET 1

Printed on: 2016/03/15 03:50 pm UNCLASSIFIED

--- END OF REPORT ---

Page 26 of 26 Printed on: 2016/03/15 03:50 pm